O GARY WATSON ROAD, PENDERGRASS, GA 30549



EXECUTIVE SUMMARY





OFFERING SUMMARY

Sale Price: \$996,600

Price / Acre \$27,500

Lot Size: $36.24 \pm Acres$

Lot Frontage: 1981 ft I-85

Zoning: AG Agricultural

Market: Pendergrass

Submarket: I-85 Corridor

Traffic Count: 53,500, I-85

PROPERTY OVERVIEW

The property is well suited for a residential development. It will require a creek crossing to access the property. The property is mostly wooded and it is bordered by Walnut Creek and I-85. There are roughly 18.5 useable acres. The attached concept plan shows 84 single family detached lots, and will require a rezoning to R4 in the city of Pendergrass. Sewer is located on the property.

LOCATION OVERVIEW

The property is located at the end of Gary Watson Rd which runs off of Hwy 332 in the City of Pendergrass. The property has roughly 2,000 ft of frontage on Highway I-85 South and is located roughly one mile west of the Hwy 129 Exit..

PROPERTY HIGHLIGHTS

- High Growth Area
- · Sewer located on the property
- Excellent visibility from I-85
- · Owner Financing available

The information contained herein is derived from a variety of sources including the owner, public records and other source Whitworth land Corporation deems to be reliable. Whitworth Land Corporation has no reason to doubt, but does not guarantee the accuracy of this information.

GRANT WHITWORTH

Revised: 7-11-2022

O GARY WATSON ROAD, PENDERGRASS, GA 30549



LOCATION MAP





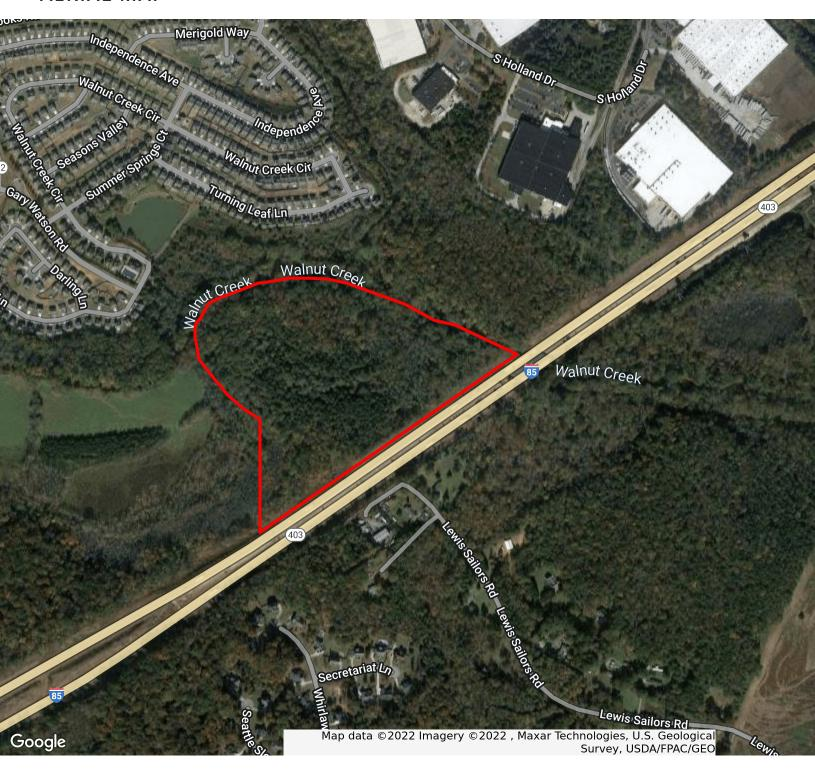
GRANT WHITWORTH 706.548.9300

grantwhitworth@gmail.com

O GARY WATSON ROAD, PENDERGRASS, GA 30549



AERIAL MAP



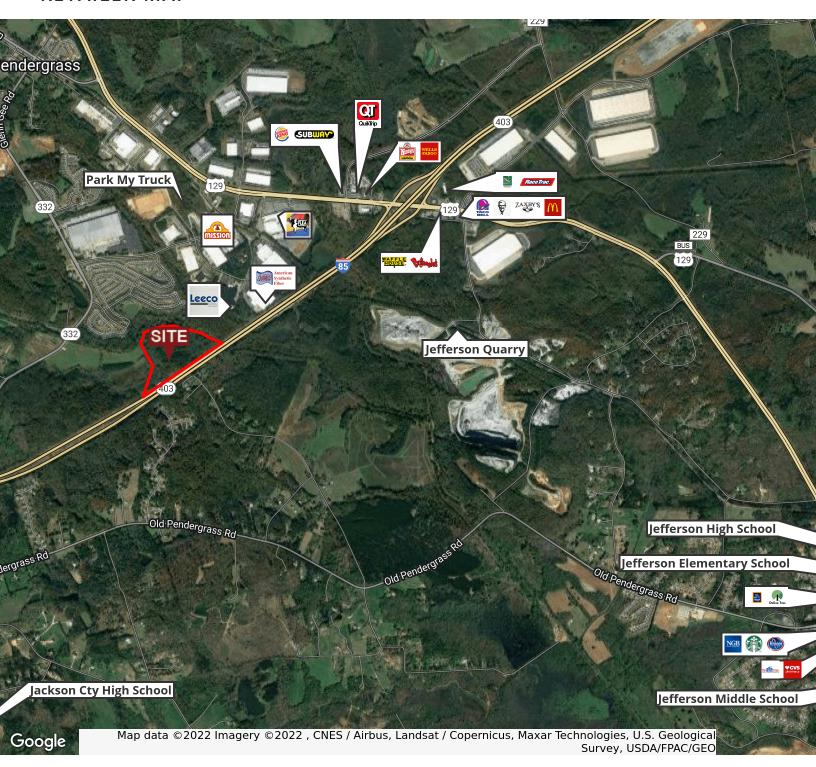
GRANT WHITWORTH 706.548.9300

grantwhitworth@gmail.com

O GARY WATSON ROAD, PENDERGRASS, GA 30549



RETAILER MAP

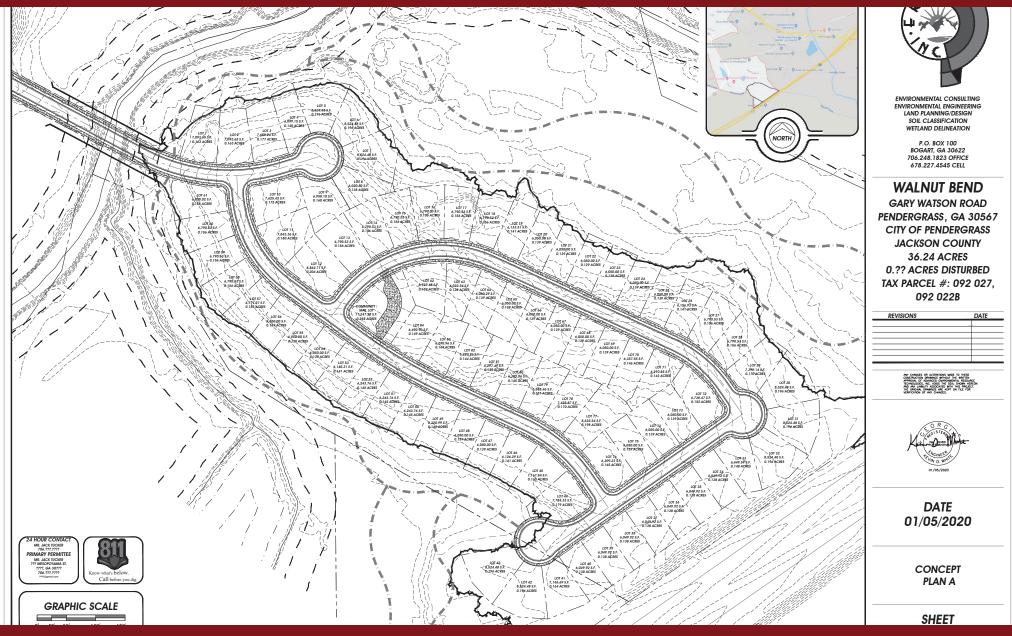


GRANT WHITWORTH

706.548.9300 grantwhitworth@gmail.com

O GARY WATSON ROAD, PENDERGRASS, GA 30549

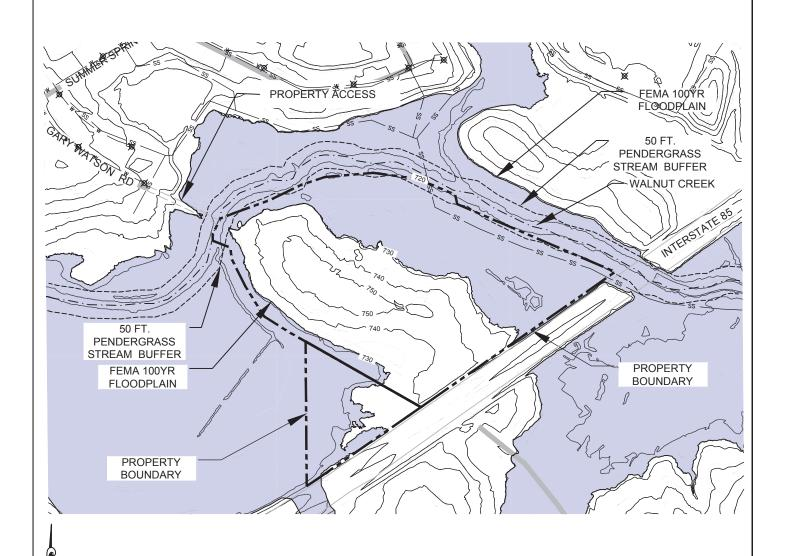




GRANT WHITWORTH 706.548.9300

grantwhitworth@gmail.com

TOTAL PROPERTY
AREA = 38.3 AC
USABLE AREA = 18.5 AC
MIN ELEV. = 712'
MAX ELEV. = 756'
AVG. SLOPE = 6.8%



Scale: 1 in = 500 ft



Carter Engineering Consultants, Inc. 3651 Mars Hill Road Suite 2000 Watkinsville, GA 30677

P: 770.725.1200 F: 770.725.1204 www.carterengineering.net **TOPO MAP**

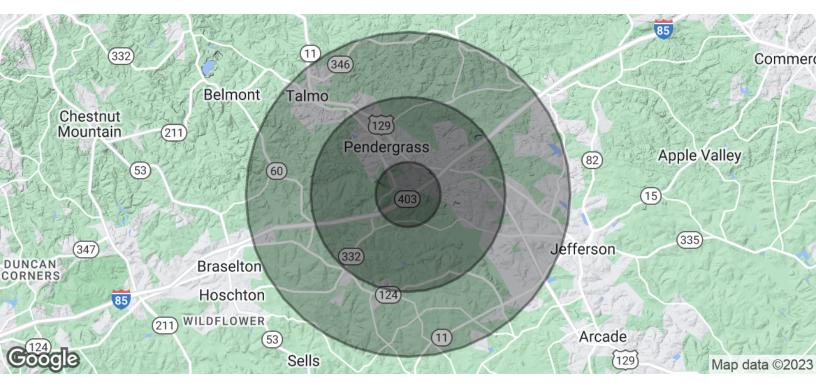
TOP PERFORMING PROPERTIES GARY WATSON RD.

JACKSON COUNTY, GEORGIA

O GARY WATSON ROAD, PENDERGRASS, GA 30549



DEMOGRAPHICS MAP & REPORT



POPULATION	1 MILE	3 MILES	5 MILES
Total Population	833	8,153	20,625
Average Age	51.3	41.0	38.2
Average Age (Male)	48.4	40.2	37.8
Average Age (Female)	51.4	40.2	37.4
HOUSEHOLDS & INCOME	1 MILE	3 MILES	5 MILES
Total Households	301	2,690	6,862
# of Persons per HH	2.8	3.0	3.0
Average HH Income	\$99,682	\$91,248	\$92,453
Average House Value	\$956,998	\$441,919	\$294,492

^{*} Demographic data derived from 2020 ACS - US Census