PROPERTY INFORMATION BROCHURE ON: *"SURROUND YOURSELF WITH THE HILLS OF ATHENS"* LOCATED IN THE THOMAS PARMER SURVEY A-782

LOCATED IN THE THOMAS PARMER SURVEY A-782 LOCATED ON CR 1503, CR 1500, AND FM 2494 ATHENS, HENDERSON COUNTY, TEXAS 75751



PROPERTY INFORMATION BROCHURE ON: *"SURROUND YOURSELF WITH THE HILLS OF ATHENS"* LOCATED IN THE THOMAS PARMER SURVEY A-782 LOCATED ON CR 1503, CR 1500, AND FM 2494 ATHENS, HENDERSON COUNTY, TEXAS 75751



The rolling hills of Athens, Texas create a magnificent backdrop for a casual, rustic getaway. The majestic elevation changes, natural spring-fed waters, beautiful foliage and a variety of wildlife paint an unforgettable picture.

Several various acreage tracts totaling approximately 148.715 acres as well as a 25.527 acre tract are available. These tracts stand out and combine all the ingredients referenced above to celebrate where East Texas begins!

Carefully planned restrictions ensure the ambiance of this acreage community and its adjoining property allowing them to maintain their natural beauty.

Only a short drive from the Dallas-Ft. Worth Metroplex, but a million miles away from the hustle and bustle of big city living, this property is a picture-perfect definition of a legacy go to retreat.

- I. **LOCATION:** The subject property is located southwest of the City of Athens on Henderson County Road 1503.
 - Directions: From downtown Athens, take Valle Vista Drive (aka FM 2494) approximately three miles and turn right on Henderson County Road 1503. Go approximately ³/₄ of a mile and entry to the property is on the right.

GPS Coordinates:	Latitude:	32.19091000000002
	Longitude:	-95.88589000000003

II. **ASKING PRICE:** See price list included herein.

III. FINANCING INFORMATION:

- A. Existing Treat as clear.
- B. Terms -
 - 1. Cash
 - 2. Conventional

IV. **PROPERTY DESCRIPTION:**

- A. 117 ACRES 6.5-acre lake, spring creek, 95% wooded with approximately 1,600' of road frontage on CR 1500 and approximately 2,500' on the Hills Drive SOLD
- B. 25.527 ACRES Walnut Creek along north boundary line, 65% wooded with large trees, marsh, beautiful home site, abundant wildlife and approximately 2,500' of road frontage on CR 1500 - SOLD
- C. 76.181 ACRES Live springs, Walnut Creek, lake site, duck marsh, 95% wooded with approximately 300 of road frontage on CR 1500 and approximately 1,140' on the Hills Drive SOLD
- D. **40.443** ACRES Live springs, Walnut Creek, pond site, 100% wooded with approximately 240' of road frontage on FM 2494 (aka Valle Vista) and approximately 30' on the Hills Drive
- E. **25.603** ACRES Live springs, pond site, 100% wooded with approximately 120' of road frontage on FM 2494 (aka Valle Vista) and approximately 60' on the Hills Drive
- F. 45.694 ACRES Spring creek, 70% wooded with approximately 120' of road frontage on FM 2494 (aka Valle Vista) and approximately 720' on the Hills Drive
- G. 36.975 ACRES Spring creek, 95% wooded with approximately 120' of road frontage on FM 2494 (aka Valle Vista) and approximately 3,200' on the Hills Drive
- H. **5** ACRES 100% wooded **SOLD**
- I. **5** ACRES 100% wooded **SOLD**
- J. 5 ACRES 100% wooded SOLD
- K. 148.715 ACRES (This combines Tracts C, D, E, F, & G) This tract combines all the features of the tracts listed above.

INDIVIDUAL INFORMATION BROCHURES AND RESTRICTIVE COVENANTS FOR EACH TRACT ARE AVAILABLE UPON REQUEST.

V. **OTHER INFORMATION:**

- A. Utilities
 - 1. Electric Oncor (903-498-3084)
 - 2.. Telephone CenturyLink (800-788-3500)
 - 3. Sewer Septic system required
 - 4. Water Water well required
 - 5. Gas None at site. Propane gas service is available.

**Note: Broker does not warrant utilities. Broker advises any prospective Buyer to verify availability of utilities with various utility companies.

- B. Easements -
 - 1. Subject to all visible and apparent easements and any easements of record.
 - 2. Subject to an Oncor electric easement
 - 3. Subject to a private access road easement, where applicable
- C. Restrictions Subject to any restrictions of record. A copy of the restrictions can be provided for review upon request.
- D. Zoning Property is not zoned and is not located within a municipality.

VI. TAXING AUTHORITY AND TAXES:

- A. Henderson County
- B. Athens Independent School District
- C. Estimated Taxes Approximately \$18.91 per acre per year with exemptions or \$70.00 per acre per year without exemptions per the Henderson County Appraisal District.
 - 1. TRACT A SOLD
 - 2. TRACT B SOLD
 - 3. TRACT C SOLD
 - 4. **TRACT D** Approximately \$764.77 per year with exemptions
 - 5. **TRACT E** Approximately \$484.15 per year with exemptions
 - 6. **TRACT F** Approximately 864.07 per year with exemptions
 - 7. **TRACT G** Approximately \$699.19 per year with exemptions
 - 8. **TRACTS H, I, and J SOLD**
 - 9. **TRACT K** Approximately \$2,812.35 per year with exemptions

*Note: The 148.715 acre property currently has a recreational, park and scenic exemption in place. The 25.527 acre property does not have a recreational, park and scenic exemption at this time.

**Note: Prospective Buyer is hereby given notice that the property could be subject to a Roll Back tax and Broker advises any prospective Buyer to consult the Henderson County Appraisal District.

VII. MINERALS:

- A. Oil, Gas, and Other Minerals Owner to reserve all oil, gas and other minerals owned subject to Seller's predecessors in title.
- B. Surface Minerals 100% of all surface minerals owned to be conveyed. Surface minerals including but not limited to clay, lignite, iron ore, top soil, sulfur or any mineral which if mined is done by surface mining operations.

VIII. **REMARKS:**

An East Texas paradise located approximately one mile from the Athens City limits. To view a drone video of this property, please visit our website at <u>www.stevegrant.com</u> or go to <u>https://youtu.be/q-mxWfDdwqA</u>.

Tract sizes can vary upon request.

Steve Grant, Drew Douglas, and Nick Grant are Licensed Real Estate Brokers in the State of Texas and have an ownership interest in this offering.

** Note: This material is based upon information which we, Steve Grant Real Estate LLC, consider reliable, but because it has been supplied by third parties, we cannot represent that it is accurate or complete, and it should not be relied upon as such. This offering is subject to errors, omissions, change of price or withdrawal without notice.



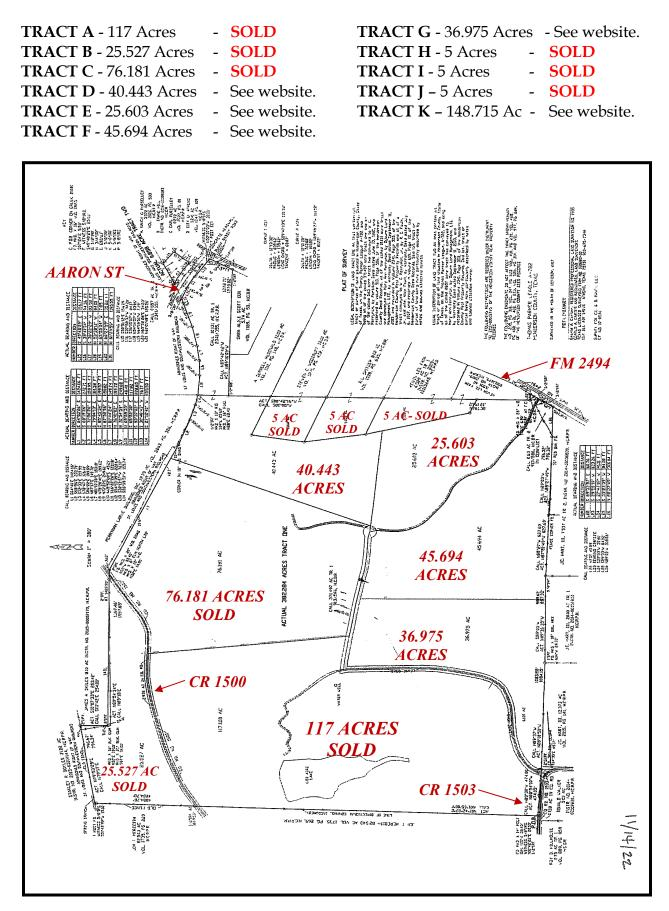




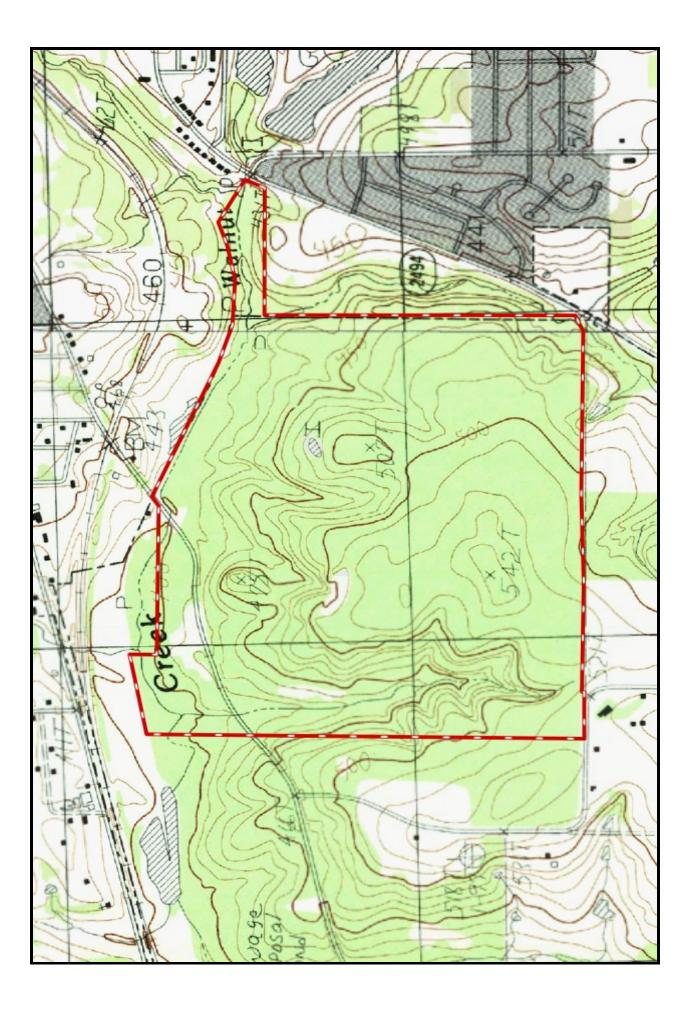


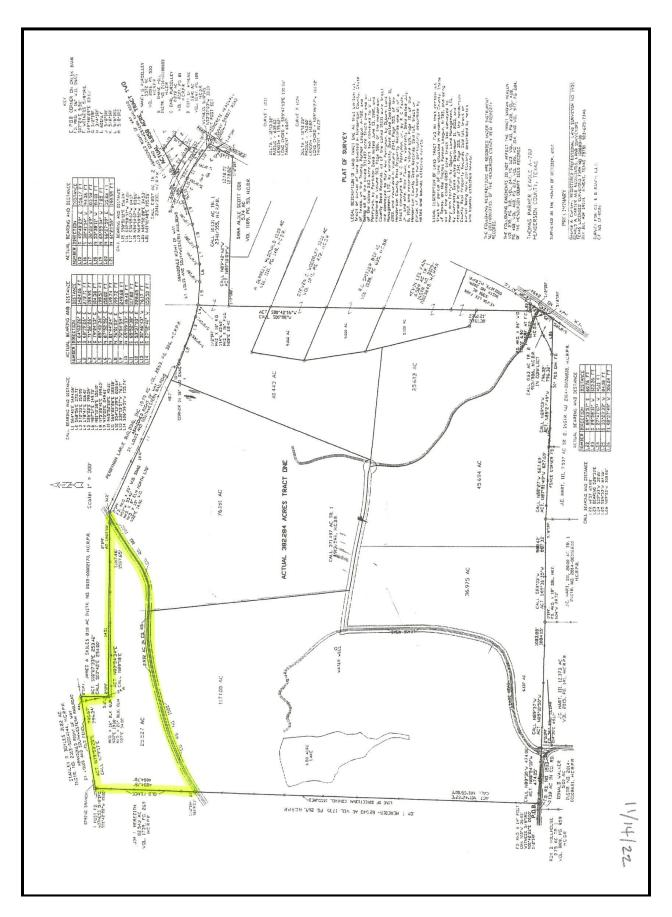


PRICE LIST



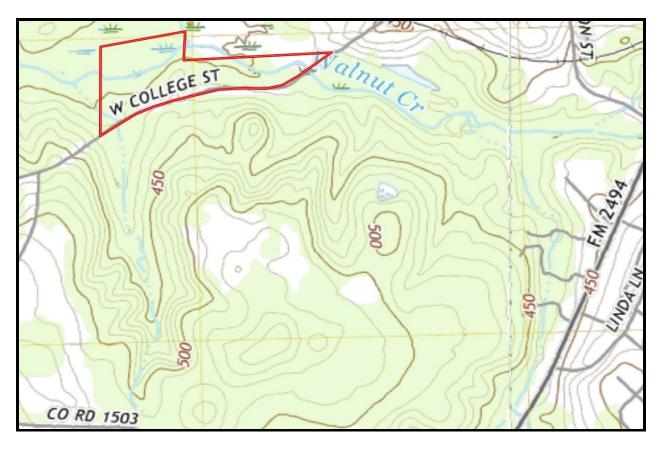




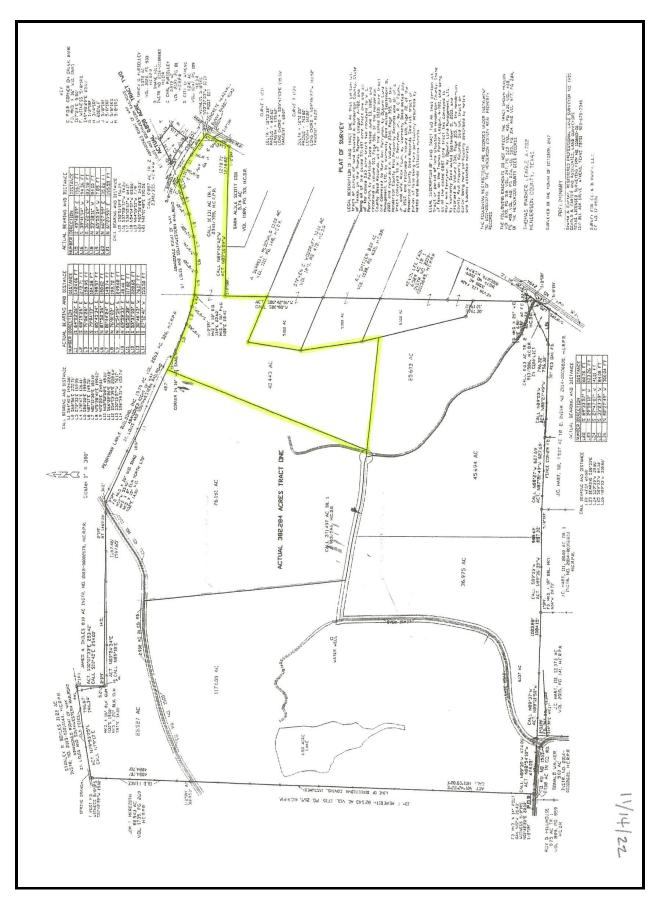


APPROXIMATELY 25.527 ACRES - AERIAL & TOPO



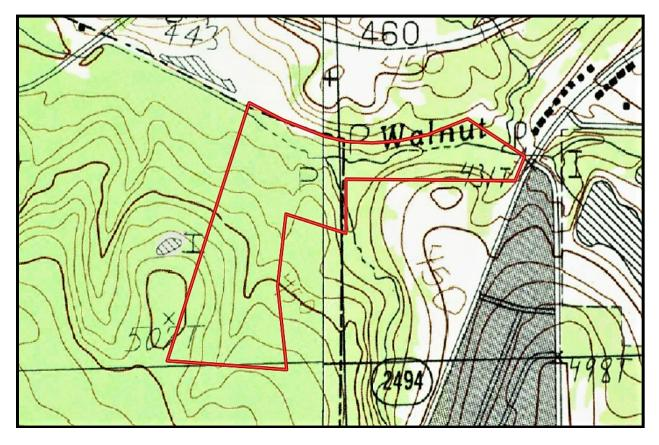


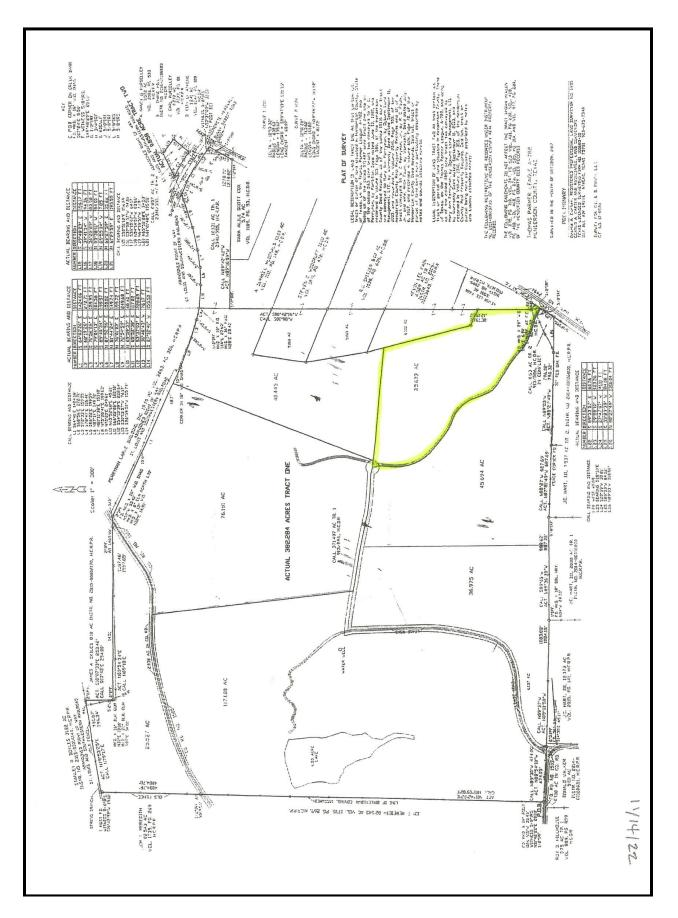
APPROXIMATELY 40.443 ACRES – SURVEY/PLAT



APPROXIMATELY 40.443 ACRES - SURVEY & TOPO

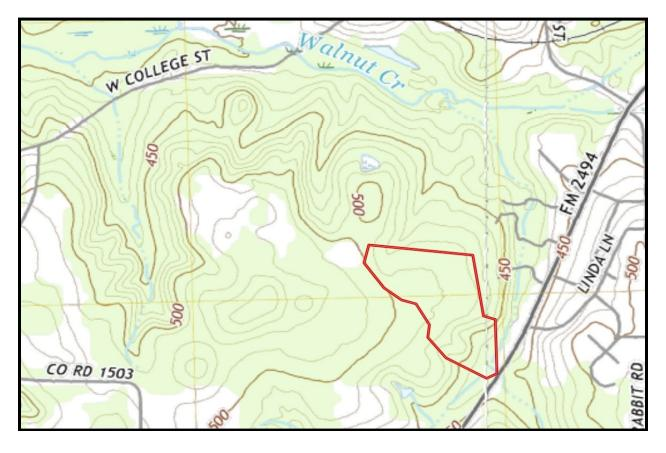




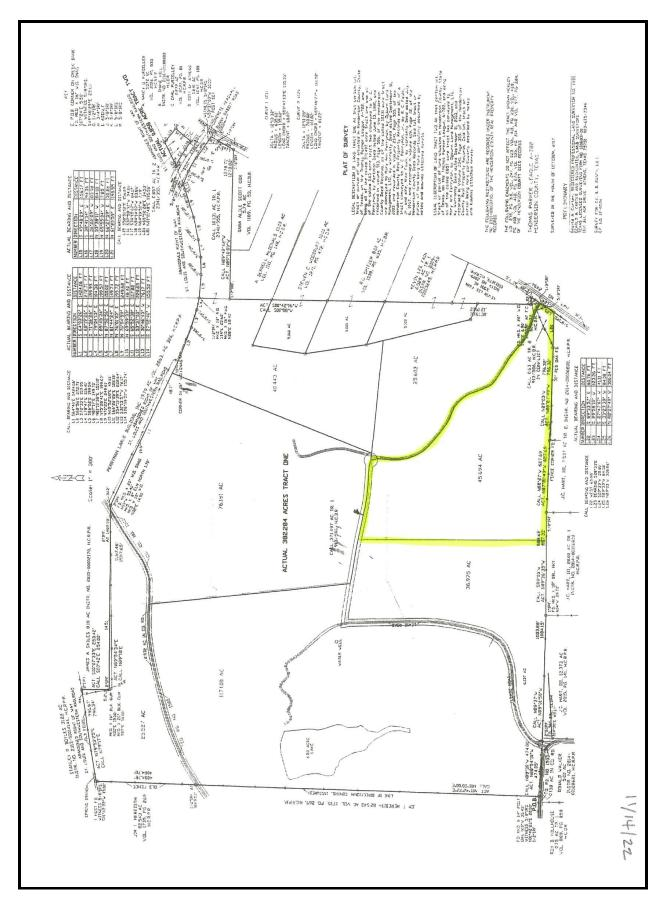


APPROXIMATELY 25.603 ACRES - AERIAL & TOPO



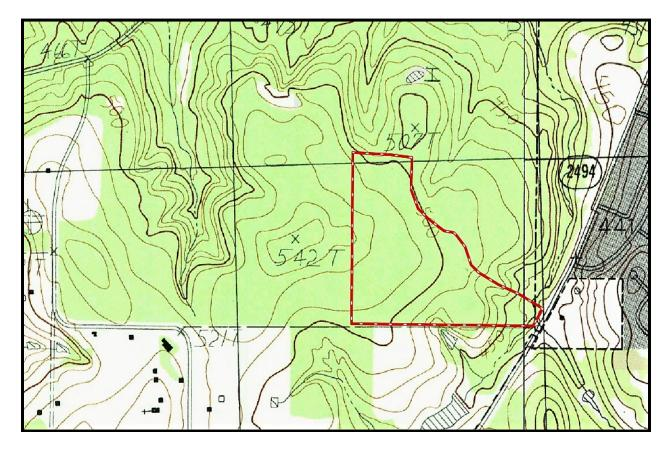


APPROXIMATELY 45.694 ACRES – SURVEY/PLAT

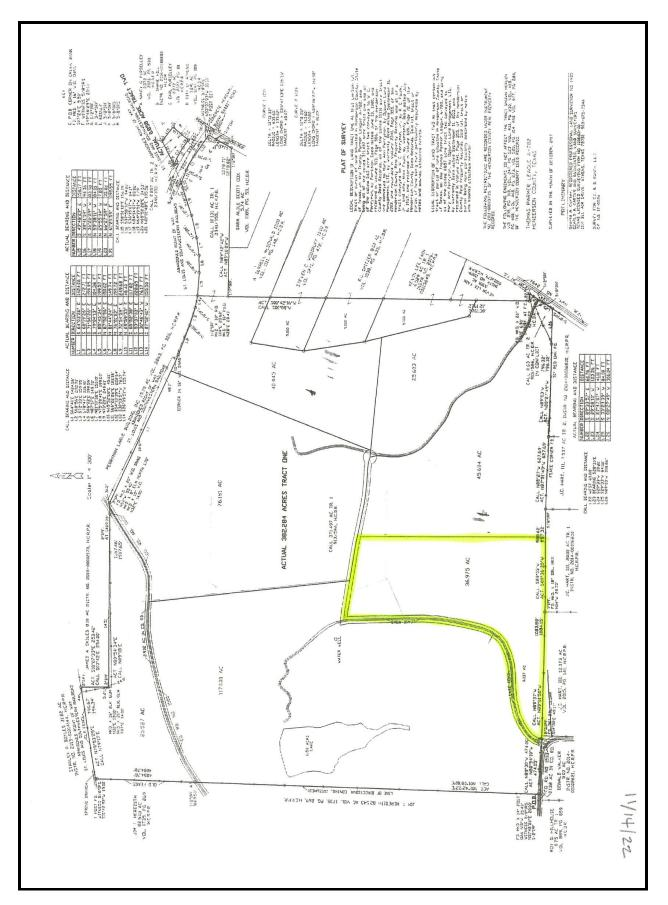


APPROXIMATELY 45.694 ACRES - AERIAL & TOPO



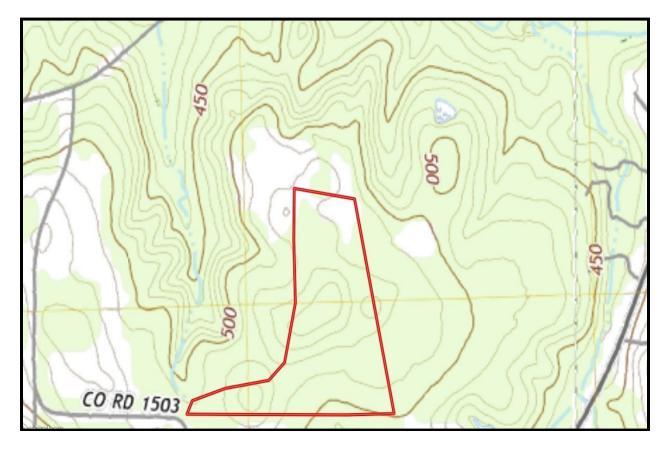


APPROXIMATELY 36.97 ACRES – SURVEY/PLAT

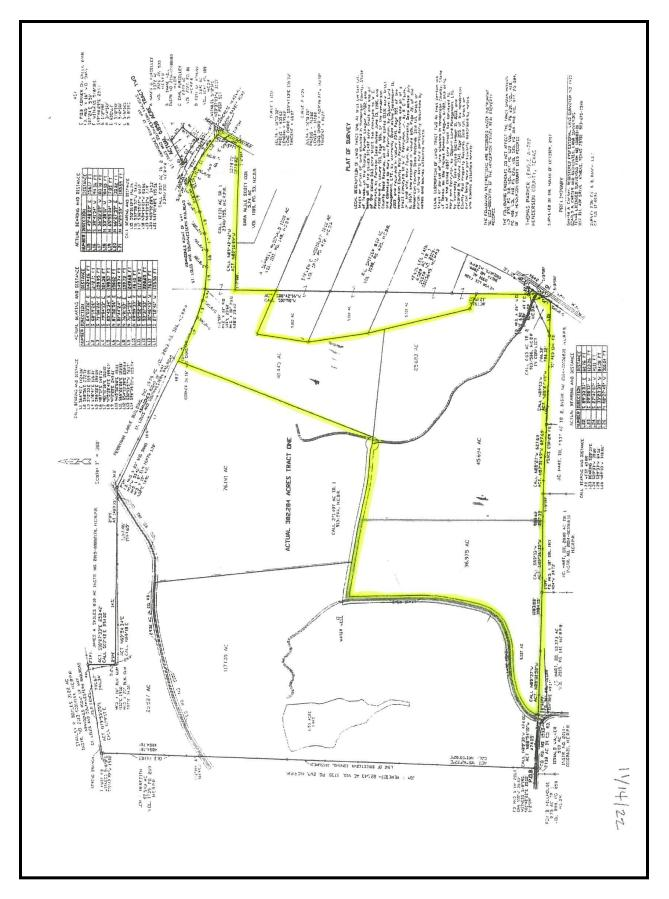


APPROXIMATELY 36.97 ACRES – AERIAL & TOPO





APPROXIMATELY 148.715 ACRES – SURVEY/PLAT



APPROXIMATELY 148.715 ACRES – AERIAL & TOPO

