FOR SALE, ±119.6 ACRES

"Tanyard Greek Tract"

AN INVESTMENT GRADE TIMBERLAND PROPERTY

A chance to own

property along Tanyard

Creek in the solitude of

Pinola, MS



Pages 2 & 3 - Pictures & Maps.

Page 4 - Location Maps.

Property Amenities

This 119.6-acre property near MS Hwy 28 offers an exceptional combination of timber investment and outdoor recreation. The land is beautifully varied, featuring mature pine and massive hardwood timber stands that have been thoughtfully managed over the years. With 34.9 acres of very high-density pine pulpwood and 37.4 acres of medium-density pine chip-n-saw, both aged 24 years, the timber stands are poised for future harvests. Additionally, the property boasts 7 acres of massive hardwood sawtimber and 25.9 acres of intermediate hardwood, both 68 years old, adding diversity and long-term value. A 12.9-acre cutover, just two years old, provides the perfect opportunity for replanting or other land use.

The property includes 990 feet of frontage along Tanyard Creek and an additional 2,560 feet along one of its tributaries, making it a picturesque haven for wildlife and outdoor enthusiasts. Rolling hills define the topography, creating a natural and scenic environment entirely free of FEMA-indicated flood zones. For easy access, the tract features 1,067 feet of frontage on MS Hwy 28 and is serviced by over 3,000 feet of interior roads. Utilities adjoin the property, with electric service from Southern Pine EPA and water provided by Boggan Ridge Rural Water Association.

Large mast-producing oaks dot the landscape, attracting abundant wildlife and creating a paradise for sportsmen. Whether you're seeking an investment in premium timberland, a recreational retreat, or a future rural homesite, this property offers endless potential. Don't miss this unique opportunity to own a truly remarkable piece of Mississippi timberland. Schedule your tour today!



Hardwood Bottom

Just the Facts:

<u>Sales Price</u>: \$389,974 or \$3,260.65/ac

Tract Acreage: GPS Mapped 119.6; Deeded 121.84; Taxed 121.5

Tract Location-

Legal: PT NW4 SE4; PT NE4 SE4; SE4 SE4; Sec. 7: PT NW4 SW4; W2 SW4 SW4; PT NE4 SW4; Section 8: T10N, R19W, Simpson County, MS Address: 2869-2873 MS

Hwy 28, Pinola, MS 39149 <u>Lat</u>: 31°51' 51.4" N <u>Long</u>: 89°56' 09.5" W

Paved Road Frontage: 1,067'
MS Hwy 28

Interior Roads: 3,012'

Utilities-

Water: Boggan Ridge Rural Water As.

Electric: So. Pine EPA

Topography: Rolling

Zoning: Rural, Timberland

Ad Valorem Taxes: 2024 \$346.07

FEMA Flood Zone: No Portions lie within the 100 year flood zone. MAP # 28127C0325D

History: Timberland

Mineral Rights: None

<u>Streams:</u> Tanyard Creek-990'; Tanyard Tributary stream 2,560'

Soils: Name, % Area, Loblolly Site Index
Ora Loam 2-5% slope, 10.9%, <u>84</u>
Pits-Udorthents complex, 0.2%, <u>84</u>
Ruston fine Sandy Loam 2-5% slope, 0.4%, <u>91</u>
Smithdale fine Sandy Loam 12-40% slope, 88.5%, <u>86</u>

<u>Driving Directions:</u> From the South intersection of Hwy 28/Hwy 43, drive Southeast on Hwy 28 for 1.2 miles; Tract will be on the right.

Owner Financing Available? No

Species Available for Hunting:

White-tailed Deer Wild Turkey

Squirrel Rabbit

Medium of Exchange: Cash or Equivalent/occupancy on closing.

Estimated Driving Times to Tract:

New Orleans: 169 mi, 2hr 49 min Baton Rouge: 160 mi, 2hr 48 min

Jackson: 43 mi, 52 min

Hattiesburg: 60 mi, 1hr 7min

Sub-dividable?: No, tract offered in it's entirety.

How to view the property: You can schedule a site visit by contacting me at (O) 601.587.4446 or (M) 601.594.1564 to set up a time, OR if you would like to visit the site on your own we request that you fill out a Temporary Access Permit at (http://www.theforestpro.com/pdf/doc 1208180549.pdf) and fax it back to (601) 587-4406.

Timber: Stand#-Type-Acres-Age

200 -(PP4)Pine Pulpwood Very High Density-34.9 ac.-24 yrs

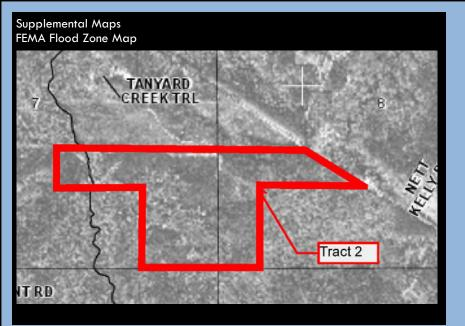
201 -(PI2)Pine Intermediate Med. Density-37.4 ac.-24 yrs

202 -(HS2)Hardwood Sawtimber Med. Density-7.0 ac.-68 yrs

203 -(HI2)Hardwood Intermediate Med. Density-25.9 ac.-68 yrs

204 -(MR0)Mixed Regeneration Low Density- $\underline{12.9}$ ac.-2 yrs

No recent timber cruise available.





Swamp Chestnut Oak Acorns



View East of Stand 204



View North of Deer Stand



View South of Stand 201





Tanyard Creek Tract

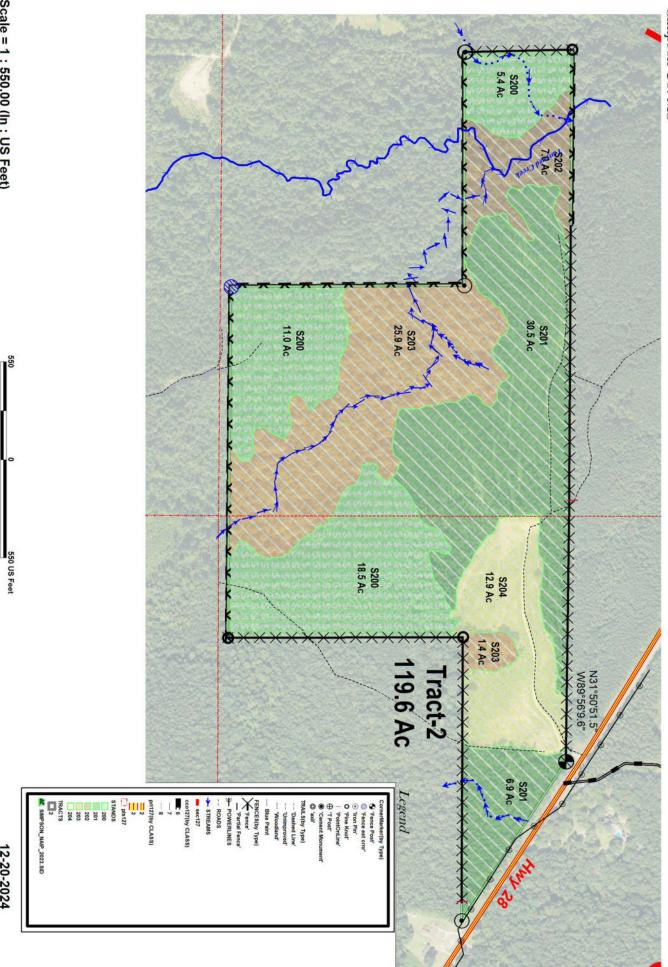
Timber Stand Map Section 7 & 8, T10N, R19W Simpson Co. MS



Total Acreage: 119.64



TIMBER & LAND MANAGEMENT COMPANY
FORSTRY | REAL ESTATE | APPRAISALS
P.O. BOX 1452 - 1710 W. Broad St. - Montheello, MS 30654
Office 601.587.4446 • Cell 601.594.1564 • Fax 601.587.4406





Office 601.587.4446 • Cell 601.594.1564 • Fax 601.587.4406

"EVERYTHING TIMBERLAND"

To view this property contact me.

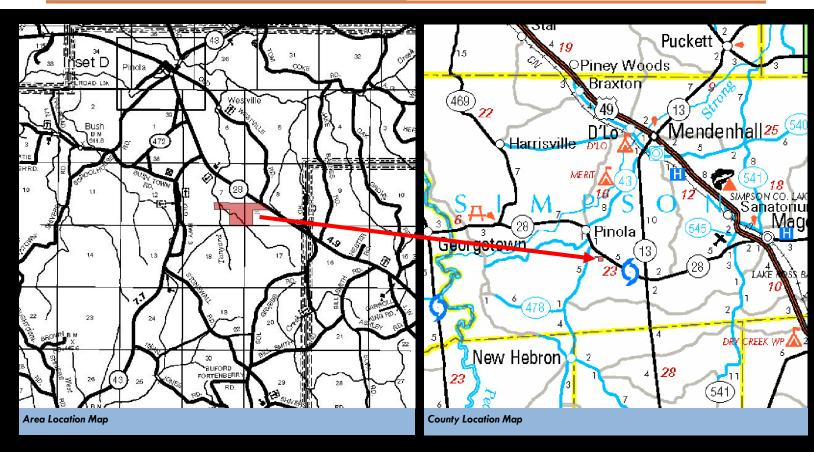


Mark E. Dale
Forester/Broker/Appraiser
Email: theforestpro@bellsouth.net
Office: 601.587.4446
Cell: 601.594.1564
Email: theforestpro@bellsouth.net

Mailing Address Line 1 Mailing Address Line 2 Mailing Address Line 3 Mailing Address Line 4 Mailing Address Line 5

Were on the Web! www.theforestpro.com www.timberlandsales.com





Disclaimer: Forest Pro LLC is the exclusive agent for this transaction. Neither Seller or Forest Pro LLC nor their representatives warrant the completeness or accuracy of the information contained herein. No representations or warranties are expressed or implied as to the property, its condition, boundaries, timber volumes, or acreage. The map is included to show approximate dimensions of the property and is included only to assist the reader in visualizing the property.